These documents have been scanned!

Do not place un-scanned documents beneath this notice! Do not remove this notice from this file!

> GPO Jacket No. 560-102 Print Order 61540 Rise Business Services, LLC Job=AZ15 5/1/2019



Box Number = AZ15015



Claim Begin-End: AMC439653-AMC439654

1 Initial Receipt



AMC#	DATE CLOSED	ADJ INITIAL	REMARKS

United States Department of the Interior Bureau of Land Management

Receipt

DIV OF LANDS, MINRLS & ENERGY ONE N CENTRAL AVE PHOENIX, AZ 85004 -4427 Phone: 602-417-9200

No:

3663193

Transaction #: 3767380
Date of Transaction: 09/20/2016

CUSTOMER:

MAITREYA KADRE
2961 SAMMY DAVIS JR DR
LAS VEGAS,NV 89109-1177 US

SEP 2 9 2016

RAM

LINE #	QTY	DESCRIPTION	REMARKS	UNIT PRICE	TOTAL
1	2.00	LOCATABLE MINERALS / MINING CLAIMS- NEW,UNADJUD, ONE OR MORE AUTH NOS / NEW MINING CLAIMS LOCATION FEE CASES: AMC439653/\$37.00, AMC439654/\$37.00		- n/a -	74.00
2	2.00	LOCATABLE MINERALS / MINING CLAIMS- NEW,UNADJUD, ONE OR MORE AUTH NOS / NEW MINING CLAIMS MAINTENANCE FEE CASES: AMC439653/\$155.00, AMC439654/\$155.00		- n/a -	310.00
3	2.00	LOCATABLE MINERALS / MINING CLAIMS- NEW,UNADJUD, ONE OR MORE AUTH NOS / NEW MINING CLAIM PROCESSING FEE CASES: AMC439653/\$20.00, AMC439654/\$20.00		- n/a -	40.00
	TOTAL: \$424.0				

	PAYMENT INFORMATION						
NOTE: It	NOTE: Items will appear on credit card statement as "Bureau of Land Mgmt CO".						
1	AMOUNT:	424.00	POSTMARKED: N/A				
	TYPE:	CREDIT CARD	RECEIVED: 09/20/2016				
		KADRE, MAITREYA 2961 SAMMY DAVIS JR DR LAS VEGAS NV 89109-1177 US					
	CARD NO:	XXXXXXXXXXXXX1256	AUTH CODE: 020851				
	NAME ON CARD:	RON PARKER					
	EXPIRES:	02/2019					
	SIGNATURE:						

REMARKS

This receipt was generated by the automated BLM Collections and Billing System and is a paper representation of a portion of the official electronic record contained therein.

These documents have been scanned!

Do not place un-scanned documents beneath this notice!

Do not remove this notice from this file!

GPO Jacket No. 560-102 Print Order 61540 Rise Business Services, LLC Job=AZ15 5/1/2019



Box Number = AZ15015



Claim Begin-End: AMC439653-AMC439654

2 Correspondence



NO DOCUMENTS FOUND

NO DOCUMENTS FOUND

These documents have been scanned!

Do not place un-scanned documents beneath this notice!

Do not remove this notice from this file!

GPO Jacket No. 560-102
Print Order 61540
Rise Business Services, LLC
Job=AZ15 5/1/2019



Box Number = AZ15015



Claim Begin-End: AMC439653-AMC439654

3 Transfers



NO DOCUMENTS FOUND

NO DOCUMENTS FOUND

These documents have been scanned!

Do not place un-scanned documents beneath this notice!

Do not remove this notice from this file!

GPO Jacket No. 560-102 Print Order 61540 Rise Business Services, LLC Job=AZ15 5/1/2019



Box Number = AZ15015



Claim Begin-End: AMC439653-AMC439654

4 Annual Filings



DEPARTMENT OF THE INTERIOR BUREAU OF LAND MANAGEMENT MINING CLAIMS

Run Date/Time: 9/24/2020

MC Maintenance Fees Paid Through the BLM Pay Portal (by Date Paid)

Page 2 Of 2

\$165.00

CBS Receipt: 4771464

Printed For Lead File # AMC439653

Agency Tracking ID: 1596058570

Number of BLM Serial Nr: 4

Assessment Year: 2021 Paid On: 7/29/2020

Total Amount Paid:\$660.00

Message: :

COYOTE 02.1

Claim Name	BLM Serial No	Lead File No	Amount Paid
MAITREYA 02	AMC438045	AMC438045	\$165.00
MAITREYA 01	AMC438046	AMC438045	\$165.00
COYOTE 01.1	AMC439653	AMC439653	\$165.00

AMC439653

AMC439654

United States Department of the Interior Bureau of Land Management

BUSINESS & SUPPORT SVCS DIV ONE N CENTRAL AVE SUITE 800 PHOENIX, AZ 85004 -4427 Phone: 602-417-9200 Receipt
No: 4771464

Transaction #: 4898286

Date of Transaction: 07/29/2020

CUSTOMER:

MAITREYA KADRE

MAITREYA WEXLER KADRE C/O BILL MCBREARTY

CEDAR CITY,UT 84721 US

LINE #	QTY	DESCRIPTION	REMARKS	UNIT PRICE	TOTAL	
1	1.00	LOCATABLE MINERALS / MINING CLAIMS- NOT NEW-UNADJUD,ONE AUTH NO. ONLY / MINING CLAIM MONEY RECEIVED CASES: AMC438045/\$660.00		- n/a -	660.00	
	TOTAL: \$660.00					

6 6 t 3	PAYMENT INFORMATION						
NOTE: It	NOTE: Items will appear on credit card statement as "BLM O Mining Claim".						
1	1 AMOUNT: 660.00 POSTMARKED: N/A						
	TYPE:	CREDIT CARD	RECEIVED:	07/29/2020			
		: MAITREYA KADRE MAITREYA WEXLER KADRE C/O BILL MCBREARTY CEDAR CITY UT 84721 US					
	CARD NO:	XXXXXXXXXXXX5356	AUTH CODE:	084506			
NAME ON CARD: MAITREYA KADRE							
	SIGNATURE:	INTERNET					

REMARKS	

This receipt was generated by the automated BLM Collections and Billing System and is a paper representation of a portion of the official electronic record contained therein.

DEPARTMENT OF THE INTERIOR BUREAU OF LAND MANAGEMENT MINING CLAIMS

Run Date/Time: 8/20/2018 MC Maintenance F

MC Maintenance Fees Paid Through the BLM Pay Portal (by Date Paid)

Page 12 Of 316

CBS Receipt: 4229106

Printed For Lead File # AMC439653

Agency Tracking ID: 1533586314

Assessment Year: 2019

Paid On: 8/6/2018

Number of BLM Serial Nr: 4
Total Amount Paid: \$620.00

Claim Name	BLM Serial No	Lead File No	Amount Paid
MAITREYA 02	AMC438045	AMC438045	\$155.00
MAITREYA 01	AMC438046	AMC438045	\$155.00
COYOTE 01.1	AMC439653	AMC439653	\$155.00
COYOTE 02.1	AMC439654	AMC439653	\$155.00

ναςαιλι rage ++ ul uz

United States Department of the Interior

Bureau of Land Management

BUSINESS & SUPPORT SVCS DIV ONE N CENTRAL AVE SUITE 800 PHOENIX, AZ 85004 -4427

Phone: 602-417-9200

Receipt

No:

4229106

Transaction #: 4344377 Date of Transaction: 08/06/2018 CUSTOMER: MAITREYA KADRE 2961 SAMMY DAVIS JR BLVD LAS VEGAS,NV 89109 US

LINE #	QTY	DESCRIPTION	REMARKS	UNIT PRICE	TOTAL
1	1.00	LOCATABLE MINERALS / MINING CLAIMS- NOT NEW-UNADJUD.ONE AUTH NO. ONLY / MINING CLAIM MONEY RECEIVED CASES: AMC438045/\$620.00		- n/a -	620.00
			ТОТА	AL:	\$620.00

	PAYMENT INFORMATION							
NOTE: I	NOTE: Items will appear on credit card statement as "BLM O Mining Claim".							
1	1 AMOUNT: 620.00 POSTMARKED: N/A							
	TYPE:	CREDIT CARD	RECEIVED:	08/06/2018				
	NAME: MAITREYA KADRE 2961 SAMMY DAVIS JR BLVD LAS VEGAS NV 89109 US							
	CARD NO:	XXXXXXXXXXX9401	AUTH CODE:	006271				
	NAME ON CARD:	MAITREYA KADRE						
	SIGNATURE:							

REMARKS	

This receipt was generated by the automated BLM Collections and Billing System and is a paper representation of a portion of the official electronic record contained therein.

Run Date: 08/28/17

DEPARTMENT OF THE INTERIOR BUREAU OF LAND MANAGEMENT MINING CLAIMS

MC Maintenance Fees Paid Through the BLM Pay Portal

CBS Receipt: 3957453

Printed For Lead File # AMC439653

Run Time: 12:44 PM

Agency Tracking ID: 1503612166

Number of BLM Serial Nr: 2

Assessment Year: 2018
Paid On: 08/24/2017

Total Amount Paid: \$310.00

Claim Name	BLM Serial No	Lead File No	Amount Paid
COYOTE 01.1	AMC439653	AMC439653	\$155.00
COYOTE 02.1	AMC439654	AMC439653	\$155.00

United States Department of the Interior Bureau of Land Management

BUSINESS & SUPPORT SVCS DIV

ONE N CENTRAL AVE SUITE 800 PHOENIX, AZ 85004 -4427

No:

3957453

Receipt

Phone: 602-417-9200

Transaction #: 4067243

Date of Transaction: 08/24/2017

CUSTOMER:

MAITREYA KADRE

2961 SAMMY DAVIS JR. BLVD. LAS VEGAS,NV 89109 US

LINE #	QTY	DESCRIPTION	REMARKS	UNIT PRICE	TOTAL
1	1.00	LOCATABLE MINERALS / MINING CLAIMS- NOT NEW-UNADJUD,ONE AUTH NO. ONLY / MINING CLAIM MONEY RECEIVED CASES: AMC439654/\$310.00		- n/a -	310.00
			TOTA	AL:	\$310.00

		PAYMENT INFORMATION		
NOTE: It	ems will appear on o	credit card statement as "BLM O Mining	Claim".	
1	AMOUNT:	310.00	POSTMARKED:	N/A
	TYPE:	CREDIT CARD	RECEIVED:	08/24/2017
		MAITREYA KADRE 2961 SAMMY DAVIS JR. BLVD. LAS VEGAS NV 89109 US		
		XXXXXXXXXXXX4755	AUTH CODE:	521177
	NAME ON CARD:	MAITREYA KADRE		
EXPIRES: 09/2019				
	SIGNATURE:			

DEMARKS	
KLWAKS	

This receipt was generated by the automated BLM Collections and Billing System and is a paper representation of a portion of the official electronic record contained therein.

These documents have been scanned!

Do not place un-scanned documents beneath this notice!

Do not remove this notice from this file!

GPO Jacket No. 560-102 Print Order 61540 Rise Business Services, LLC Job=AZ15 5/1/2019



Box Number = AZ15015



Claim Begin-End: AMC439653-AMC439654

5 Miscellaneous



NO DOCUMENTS FOUND

NO DOCUMENTS FOUND

These documents have been scanned!

Do not place un-scanned documents beneath this notice!

Do not remove this notice from this file!

GPO Jacket No. 560-102 Print Order 61540 Rise Business Services, LLC Job=AZ15 5/1/2019



Box Number = AZ15015



Claim Begin-End: AMC439653-AMC439654

6 Location Notices-Amendments and Supporting Documents



INING CLAIM STATUS PORT


Data Entered: 09/29 //C RAM	MTP Checked By:
	Will Checked By:
,	GEO Checked By:
LEAD SERIAL NUMBER: AMC 439653	thru AMC <u>439654</u>
NUMBER OF CLAIMS & TYPE:	CHARGES:
LODE	Location Fee @ \$37 = \$ 74
PLACER	Processing Fee @ $$20 = 40
ASSOCIATION PLACER	Maintenance Fee @ \$155 = \$ 3/0
MILL SITE	Add'l Maint Fee for Assoc Placer = \$
TUNNEL SITE	SUBTOTAL \$ 424
TOTAL ACREAGE: Per Claim	Other Fees \$
NUMBER OF LOCATORS:	Other Fees \$
NOWIBER OF LOCATORS:	TOTAL \$
T R	SEC
T R T R T R	SEC
T	SEC SUBJ TO PL 359: Yes [] No []
T	SEC SUBJ TO PL 359: Yes [] No []
T R T R T R T R T R T R T R T R T R T R	SEC
T R T R T R T R T R T R T R T R T R T R	SEC
T R T R T R T R T R T R T R T R T SHA[] FOREST SERVICE[] WILDERNESS AREA[] SPLIT ESTATE: N/A[] SX[] PX[] OTHER[SRHA[] Was proper Notice filed if locate SECONVEYED MINERALS ON BLM LAND REQUIRE OPENING Open to Entry OnN/A OMMENTS/STATUS: VOID[] PARTIALLY VOID[]	SEC

DATE 5/22/2017 INITIALS PM

LOCATION NOTICE FOR PLACER MINING CLAIM

NOTICE IS HEREBY GIVEN that the Coyote-01.1 placer mining claim has been located by whose current mailing address is Maitreya McClendon Wexler nee Maitreya Kadre

2961 Sammy Davis Jr. Blvd. suite 431 Las Vegas, Nevada 89109



The general course of this claim is East to West and is situated in Pinal County, Arizona.

The claim is 1,320 feet in length and 660 feet in width. This claim runs from the location monument on which the location notice is posted (being the northeast corner of the said claim), approximately 660 feet in a southerly direction to the south end line and 1,320 feet in a westerly direction to the west end line.

The claim is marked by four 2"x2"x4' monuments, one at each corner of the claim.

The location monument on which this notice is posted is situated within Section 20, Township 9 South, Range 11 East, Gila Salt River Base and Meridian, Arizona. This claim encompasses portions of the following: N 1/2, NW 1/4, NW 1/4, Section 20, Township 9 S, Range 11 East.

Gila Salt River Base and Meridian, Arizona.

The locality of this claim with reference to some natural object or permanent monument and additional information (if any) concerning its locality are as follows: None

DATED AND POSTED on the ground this 19th of September 2016.

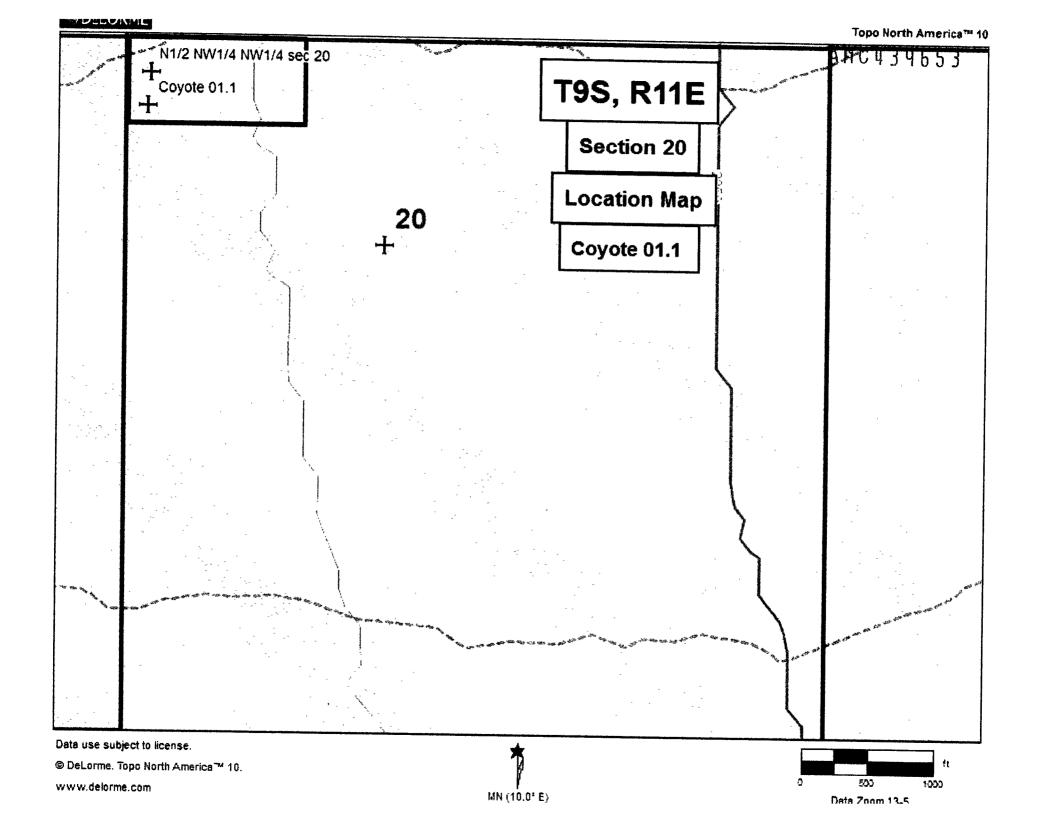
LOCATOR (s) Owners

Maitreya McClendon Wexler nee Maitreya Kadre

Ву

Ron Parker/Agent for Owners


AHC 9.29 5 3



LOCATION NOTICE FOR PLACER MINING CLAIM

NOTICE IS HEREBY GIVEN that the Coyote-02.1 placer mining claim has been located by whose current mailing address is Maitreya McClendon Wexler nee Maitreya Kadre

2961 Sammy Davis Jr. Blvd. suite 431 Las Vegas, Nevada 89109



The general course of this claim is East to West and is situated in Pinal County, Arizona.

The claim is 1,320 feet in length and 660 feet in width. This claim runs from the location monument on which the location notice is posted (being the northeast corner of the said claim), approximately 660 feet in a southerly direction to the south end line and 1,320 feet in a westerly direction to the west end line.

The claim is marked by four 2"x2"x4' monuments, one at each corner of the claim.

The location monument on which this notice is posted is situated within Section 20, Township 9 South, Range 11 East, Gila Salt River Base and Meridian, Arizona. This claim encompasses portions of the following: S 1/2, NW 1/4, NW 1/4, Section 20, Township 9 S, Range 11 East.

Gila Salt River Base and Meridian, Arizona.

The locality of this claim with reference to some natural object or permanent monument and additional information (if any) concerning its locality are as follows: None

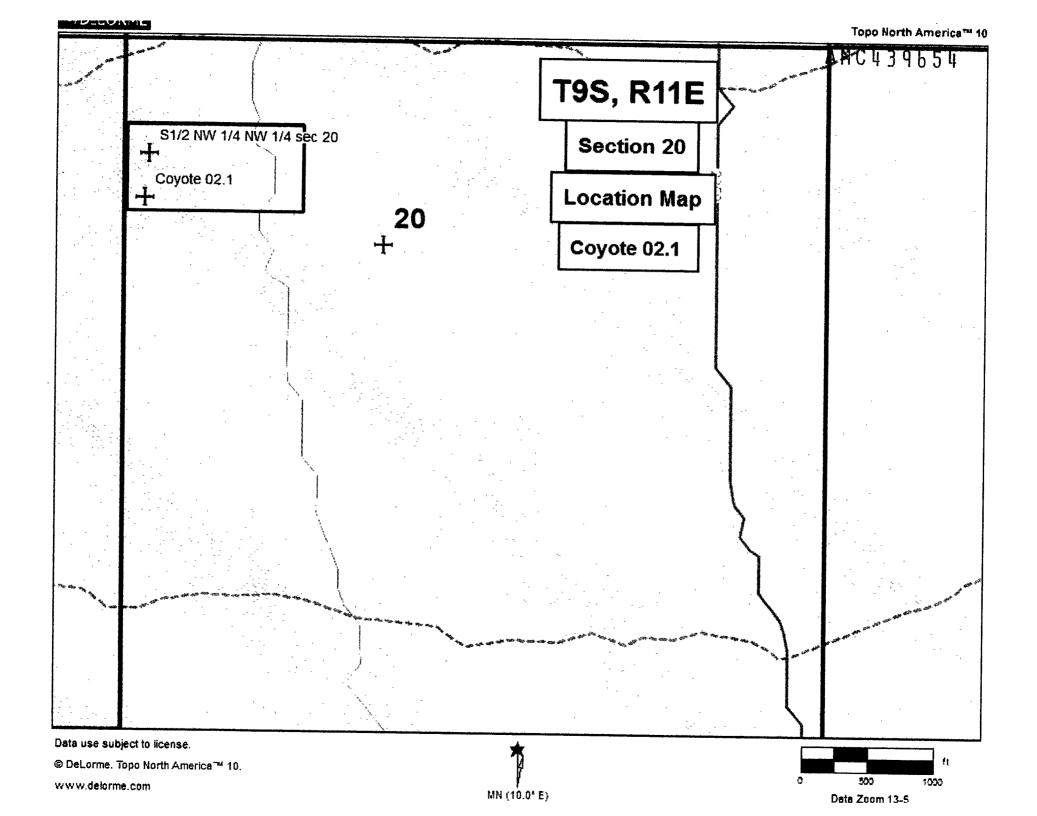
DATED AND POSTED on the ground this day 19th of September 2016.

LOCATOR (s) Owners

Maitreya McClendon Wexler nee Maitreya Kadre 2961 Sammy Davis Jr. Blvd. suite 431 Las Vegas, Nevada 89109

Ron Parker/Agent for Owners

A110139554



TOWNSHIP 9 SOUTH RANGE II EAST OF THE GILA AND SALT RIVER MERIDIAN, ARIZONA

STATUS OF PUBLIC DOMAIN LAND AND MINERAL TITLES

PINAL COUNTY

	,		4 3982 3 3983 2 3983 1 3984			INDEX TO SEGREGATED TRACT
33 17	. + + + /				<u> </u>	RESURVEY ORIGINAL SURVEY TRACT NO T R SEC SUSSEVISION
- 6	5	4	3	2	11	
93 30	150					
34 06	100 8 P. P.					
1	PAN OTO			SG 8/3/1921	02-07-0043 D/C	
1512	(i					
36 18						
36.18						FOR ORDERS EFFECTING DISPOSAL OR USE C UNIDENTIFIED LANDS WITHDRAWN FOR CLASS
37 39 7 8 1 2	8	9	10	11	12	MINERALS, WATER AND/OR OTHER PUBLIC PUREFER TO INDEX OF MISCELLAMEOUS DOCUMENTS.
J 25 10						DIST NO 4
98 10						UIST NO 4
" + +						
8 53						
38 67						
⊣ 18	17	16	15	14	13	
⊣ 18 ¹⁸⁶⁹						
38 71						
		SG 8/3/1921	1115900 115334 D/C All Min All Min	1112977 D/C All Min		
38 86	1		1105.303			
⊣ (1185292 D/C DG			
39 16						
39 44 19	20	21	55	23	24	
,						
39 74		AP 010707	10772070		asses.	
		AR 010797 WD Recon	1073879 D/C All Min	Canal Service of the		
40 00 '				ER ER EL		
40 25		A 21398 R/V 50				
	29	28	27	26	25	
40 49		<i>M</i> 20	-	25		
2 E = 2 2 2 2 2 2 2 2 2 2 2 2 2 2 2 2 2		55.05 50.05				
40 74	== <u>-</u>	AZA 28				
10 90			1			
4						
40 99 ¹						
₄₁₀₇ ⊣ 31	32	33	34	35	36	
						CURRENT TO BY
41 16				A 8778 R/W AR 010797		
1	SG 8/3/1921			1 VII Parcon All Min	SG 8/3/1921	Lat 32° 35′48° N Long 111° 09′08° W
				4528 R/V 55'		Could 111 03.08. A
			ALE ao 60	The state of the S	WARNING STATEMENT group's Record of Title and should be used	

RUN DATE:

09/20/2016 Page 1 of 1

Input Parameters for Geographic Report with Land

System Id = CR

Admin State = AZ

Geo State =

Casetype Begins With

Case Disp Txt = AUTHORIZED, CANCELLED, EXPIRED, PENDING, REJECTED, RELINQUISHED, VOID, WITHDRAWN

Mer Twp Rng =

Section =

Mtrs = 14 0090S 0110E 020, 14 0090S 0110E 999

Commodity =

Commodity Txt =

Pending Org =

Pend Org Decode =

Total Rows Returned:

0